

Discover the villages and beaches of Tinos

Plan Days 4

Explore the treasures of Tinos! Days of relaxation and navigation in the villages and beaches of the island, having as a starting point Chora!



By: Wondergreece Traveler

PLAN SUMMARY



Day 1

1. Port of Tinos

About region/Access & Useful info

2. Poseidonio

Accommodation

3. Kionia

Nature/Beaches

4. Poseidonio

Accommodation

5. Triantaros

About region/Main cities & villages

6. Arnados

About region/Main cities & villages

7. Dio Horia

About region/Main cities & villages

8. Poseidonio

Accommodation

Day 2

1. Poseidonio

Accommodation

2. Kalivia

Nature/Beaches

3. Kardiani

About region/Main cities & villages

4. Pyrgos

About region/Main cities & villages

5. Panormos

About region/Main cities & villages

6. Agia Thalassa

Nature/Beaches

7. Isternia

About region/Main cities & villages

8. Poseidonio

Accommodation

Day 3

1. Poseidonio

Accommodation

2. Kolimpithra

Nature/Beaches

3. Volax (Volakas)

About region/Main cities & villages

4. Santa Margarita

Nature/Beaches

5. Tripotamos

About region/Main cities & villages

6. Tinos - Chora

About region/Main cities & villages

×

×

×



Day 4

1. Poseidonio

Accommodation

2. Tinos - Chora

About region/Main cities & villages

- 3. Panagia Evangelistria Culture/Churches & Monasteries
- 4. Museums of Evangelistria Culture/Museums
- 5. Cultural Foundation of Tinos Culture/Museums
- 6. Port of Tinos

About region/Access & Useful info







1. Port of Tinos
About region / Access & Useful info



Απόσταση: Start - **Χρόνος:**

- |-

GPS: N37.53860837178717, W25.1577120724304



2. Poseidonio
Accommodation



Απόσταση:

by car 3.0km **Χρόνος:**

07′

GPS: N37.5374448172236, W25.162340346533256



refreshing air of Cyclades!

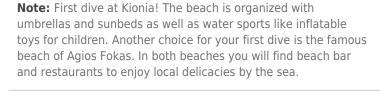
3. Kionia
Nature / Beaches



Απόσταση:

by car 3.0km **Χρόνος:**

GPS: N37.55239127199477, W25.138695152114906



Note: Welcome to Tinos! Settle in your room! Step out on your balcony overlooking the sea and the town and breathe the



4. Poseidonio
Accommodation



Απόσταση:

by car 3.0km **Χρόνος:**

07′

GPS: N37.5374448172236, W25.162340346533256





5. Triantaros About region / Main cities & villages



Aπόσταση: by car 6.4km Χρόνος:

12

GPS: N37.55992639999999, W25.192275999999993

Note: The exploration includes 3 wonderful villages. Worth walking in the alleys and when you feel like you can enjoy raki or wine with local delicacies on the square, under plane trees or overlooking the Tinian land and sea!



6. Arnados About region / Main cities & villages



Απόσταση:by car 2.2km **Χρόνος:**32'

GPS: N37.5634232, W25.18730729999993



7. Dio Horia About region / Main cities & villages



Απόσταση: on foot 1.3km **Χρόνος:** 20′

GPS: N37.5623814, W25.197210100000007



8. Poseidonio
Accommodation



Aπόσταση: by car 8.6km Χρόνος:

GPS: N37.5374448172236, W25.162340346533256

Note: Time to rest! For those who still have energy, the bars in Chora are just 100 meters away from the hotel!





1. Poseidonio
Accommodation



Απόσταση:

Start -

Χρόνος:

_

GPS: N37.5374448172236, W25.162340346533256



2. Kalivia Nature / Beaches

Note: One of the most beautiful beaches! Here you will find natural shade under tamarisk trees and a relaxing beach bar that offers umbrellas and sunbeds and serves coffee, sodas,

the day starts with exploring the Exo Meria.

Note: Good morning! Breakfast is ready, charge your batteries,



Απόσταση:

by car 16.3km

Χρόνος:

27′

GPS: N37.591798635122736, W25.07352289587095



light snacks and more.

3. Kardiani About region / Main cities & villages

Note: A village that will get in your heart! Walk through it, enjoy the view from the church of the Agia Triada and Kioura

and freshen in the springs of the village!



Απόσταση:

by car 5.2km

Χρόνος:

1h09′

GPS: N37.60497920135681, W25.075030926983572



4. PyrgosAbout region / Main cities & villages



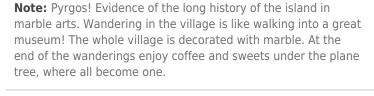
Απόσταση:

by car 8.8km

Χρόνος:

15

GPS: N37.64020193726721, W25.04083213239744





5. PanormosAbout region / Main cities & villages



Απόσταση:

by car 2.8km

Χρόνος:

40′

GPS: N37.65124559188487, W25.050981611309794

Note: The afternoon will find you at the picturesque Panormos!



6. Agia Thalassa Nature / Beaches



Απόσταση:by car 2.3km **Χρόνος:**31'

GPS: N37.65920668020629, W25.05967355146481

Note: Always there is time for a last dive during sunset! Agia Thalassa, quiet with a view of Panormos and Planitis is definitely excellent choice. After a refreshing swim enjoy seafood and more in the taverns of the village.



7. Isternia
About region / Main cities & villages



Απόσταση:by car 9.4km **Χρόνος:**

GPS: N37.6220527, W25.05295560000002

Note: One night in Cyclades closes ideally with evening drink and view of the sea! At Isternia you will feel the Cycladic atmosphere, with view that fascinates and great places to drink wine, cocktails and more.



8. Poseidonio
Accommodation



Απόσταση:by car 18.6km **Χρόνος:**31'

GPS: N37.5374448172236, W25.162340346533256

Note: Back to Poseidonio! Enjoy the privacy of your balcony with evening lights of Chora relecting on the sea.





1. Poseidonio
Accommodation



Απόσταση:

Start -

Χρόνος:

-

GPS: N37.5374448172236, W25.162340346533256



2. Kolimpithra
Nature / Beaches

necessary equipment and lessons. At the small beach



Απόσταση:

by car 14.5km

Χρόνος:

23′

GPS: N37.63091380840148, W25.145531967950433



3. Volax (Volakas)
About region / Main cities & villages

Note: One of the most famous beaches and not without reason! Ideal for swimming, relaxing and water sports such as surf, paddle surf and paddle board. Here you will find a school for the

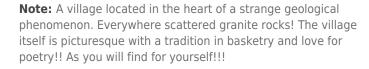


Απόσταση:

by car 9.6km **Χρόνος:**

16'

GPS: N37.59215696804414, W25.1780494497375





4. Santa Margarita Nature / Beaches



Απόσταση:

by car 12.1km

Χρόνος:

28′

GPS: N37.56393046593752, W25.234219402371195



5. TripotamosAbout region / Main cities & villages



Απόσταση:by car 15.3km **Χρόνος:**33΄

GPS: N37.5703293, W25.16797280000003

Note: Walk the winding alleys and arches, below the imposing Exomvourgo.



6. Tinos - Chora About region / Main cities & villages



Απόσταση:by car 4.8km **Χρόνος:**08'

GPS: N37.54053100921106, W25.162282556591776



7. Poseidonio
Accommodation

Note: Back to Chora for dining!



Απόσταση: on foot 0.4km **Χρόνος:** 06′

GPS: N37.5374448172236, W25.162340346533256





1. Poseidonio Accommodation



Απόσταση:

Start -

Χρόνος:

GPS: N37.5374448172236, W25.162340346533256



2. Tinos - Chora About region / Main cities & villages

Note: We are glad to have you with us! Hope we see you again!



Απόσταση:

on foot 0.3km

Χρόνος:

05'

GPS: N37.54053100921106, W25.162282556591776



Note: Morning walk in Chora! If you are interested in products of Tinos, here you will find a wide variety of almond sweets and local diary products!



3. Panagia Evangelistria Culture / Churches & Monasteries

Note: Visit Panagia Evangelistria, either you are pilgrims or not!

The church impresses with its countless offerings. Here you will also find museums, with excellent examples of Tinian art and



Q Location: Tinos

Απόσταση: on foot 0.3km

Χρόνος:

03′

GPS: N37.54261097484161, W25.16273316770628



more.

4. Museums of Evangelistria Culture / Museums



Q Location:

Tinos

Contact: T: (+30) 22830 22256

Απόσταση:

on foot 0.1km

Χρόνος:

GPS: N37.54243232976475, W25.162888735829142



5. Cultural Foundation of Tinos Culture / Museums



Contact: T: (+30) 22830 24742-3

Απόσταση:

P Location:

Tinos

on foot 0.9km

Χρόνος:

GPS: N37.535919999171355,

Note: The Foundation hosts many periodic exhibitions, but there is also the permanent exhibition of Giannoulis Chalepas.



6. Port of Tinos About region / Access & Useful info



Απόσταση: on foot 0.8km

Χρόνος: 10′

GPS: N37.53860837178717, W25.1577120724304

Πρόσβαση και Χρήσιμες πληροφορίες



Tinos

Access

By boat: The island of Tinos is located relatively close to Piraeus port, since the distance with a speed boat is just 3,5 hours and with a ferry boat 5 hours. There are itineraries from and to Tinos available from the ports of Piraeus, Rafina (4 hours with the ferry or 2,5 with speedboat), Andros, Mykonos and Syros.

By plane: There isn't an airport in Tinos. You could use the airport of a nearby island, such as Syros or Mykonos and then with a boat reach Tinos. If you want to travel to Tinos in August, it would be better if you booked your plane or boat tickets early, since a lot of people visit the island because the celebration of 15th of August, the holiday of the Virgin Mary.

www.hcaa-eleng.gr/greek/airports/syros/syros.html

Athens Airport: (+30) 210 3530000

Local transportations

For your local transportations you can use Tinos Buses. There are often itineraries that connect Chora with the island's villages and beaches. If you decide to rent a car, the road network of the island is really good and will help you explore the island. You can get itineraries information in the website: www.kteltinou.gr

Useful telephone numbers

Health Services

Ambulances: 166

Health Center of Tinos: (+30) 22830 22210, 23781-3

Health Center of Pyrgos: (+30) 22830 31831

Municipality

City Hall of Tinos: (+30) 22833 60100-5

Police Authorities

Police: 100

Police Department of Chora: (+30) 22830 22100, 22255

Tourist Police: (+30) 22830 23670

Port Authorities

Port Authority of Tinos: (+30) 22830 22348, 22220 Port Authority of Piraeus: (+30) 210 226000-4

Fire Services, Forestry

Fire Service: 199

Fire Service of Tinos: (+30) 22830 23129

Transportations

Tinos Buses: (+30) 22830 22440 Tinos: (+30) 22830 22470 Pyrgos: (+30) 6977446176