

# Relaxation and rejuvenation at Byzantio Bungalows!

Plan Days 4

Tinos having as base the Byzantio Beach Bungalows, in Laouti beach!



By: Wondergreece Traveler

# **PLAN SUMMARY**



Day 1			
1. Port of Tinos About region/Access & Useful info	×		
2. Byzantio Beach Bungalows Accommodation			
3. Triantaros About region/Main cities & villages			
4. Dio Horia About region/Main cities & villages			
5. Arnados About region/Main cities & villages			
6. Byzantio Restaurant Food, Shops & Rentals/Food			
7. Byzantio Beach Bungalows Accommodation			
Day 2			

×

 Byzantio Beach Bungalows Accommodation
Pahia Ammos

- Nature/Beaches 3. Volax (Volakas) About region/Main cities & villages
- 4. Kolimpithra
- Nature/Beaches 5. Monastery and Faculty of Ursuline
- Culture/Monuments & sights 6. Byzantio Beach Bungalows
- Accommodation 7. Byzantio Restaurant Food, Shops & Rentals/Food

1. Byzantio Beach Bungalows Accommodation	×	
2. Isternia		
About region/Main cities & villages		
3. Pyrgos		
About region/Main cities & villages		
4. Giannoulis Chalepas Museum		
Culture/Museums		
5. Museum of Marble		
Culture/Museums		
6. Panormos		
About region/Main cities & villages		
7. Agia Thalassa		
Nature/Beaches		
8. Kavalourko		
Nature/Beaches		

9. Aeolus

Culture/Monuments & sights

10. Byzantio Beach Bungalows Accommodation

#### Day 4

1.	Byzantio	Beach	Bungalows
	Accomm	nodatio	n

2. Tinos - Chora About region/Main cities & villages ×

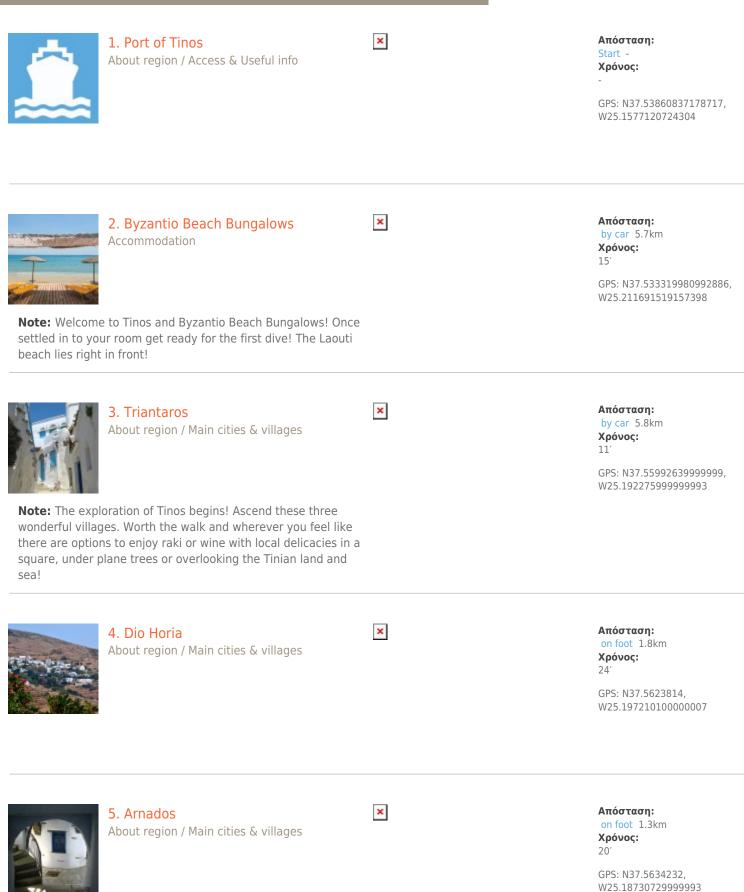
3. Panagia Evangelistria Culture/Churches & Monasteries

4. Museums of Evangelistria Culture/Museums

5. Cultural Foundation of Tinos Culture/Museums

6. Port of Tinos About region/Access & Useful info







6. Byzantio Restaurant Food, Shops & Rentals / Food ×

**Note:** The evening will find you at Byzantio Restaurant. Tinian flavors of local products! An ideal way to complete your first day on the island.



7. Byzantio Beach Bungalows Accommodation ×

Contact: (+30) 22830 22405, 22409

**Απόσταση:** by car 8.1km **Χρόνος:** 16΄

GPS: N37.53338804462783, W25.21165933264922

**Απόσταση:** on foot 0.0km **Χρόνος:** 00'

GPS: N37.533319980992886, W25.211691519157398

**Note:** Time to rest. Fall asleep with the sea breeze and the sound of the sea!

#### Day 2 WONDERGREECE × Απόσταση: 1. Byzantio Beach Bungalows Start -Accommodation Χρόνος: GPS: N37.533319980992886, W25.211691519157398 Note: Good morning! Time for breakfast! × Απόσταση: 2. Pahia Ammos by car 3.2km Nature / Beaches Χρόνος: 46 GPS: N37.54225266141182, W25.22909925396732 Note: A beach of untouched beauty! Get the necessary! Water, shade (there is no natural shade). × Απόσταση: 3. Volax (Volakas) by car 16.7km About region / Main cities & villages Χρόνος: 31′ GPS: N37.59215696804414, W25.1780494497375 Note: A village located in the heart of a strange geological phenomenon. Everywhere scattered granite rocks! In addition the village itself is picturesque with a long tradition of basketry and with love for poetry !! As you will see for yourself !!! × Απόσταση: 4. Kolimpithra by car 16.7km Nature / Beaches Χρόνος: 31′ GPS: N37.63091380840148, W25.145531967950433 **Note:** One of the most famous beaches and not without reason! Ideal for swimming, relaxing and water sports such as surf, paddle surf and paddle board. Here you will find a school for the necessary equipment and lessons. ♀Location: × 5. Monastery and Faculty of Ursuline Loutra Culture / Monuments & sights Απόσταση: by car 7.3km Χρόνος: 13′ GPS: N37.585425277155196, Note: A unique journey through time, like being in a period film! W25.160512409786975

A place untouched of time!



6. Byzantio Beach Bungalows Accommodation



**Απόσταση:** by car 12.4km **Χρόνος:** 22'

GPS: N37.533319980992886, W25.211691519157398

**Note:** The afternoon is dedicated to diving !! On the beach in front of the hotel Ray will introduce you to the underwater world of the island! www.divetinos.gr



7. Byzantio Restaurant Food, Shops & Rentals / Food ×

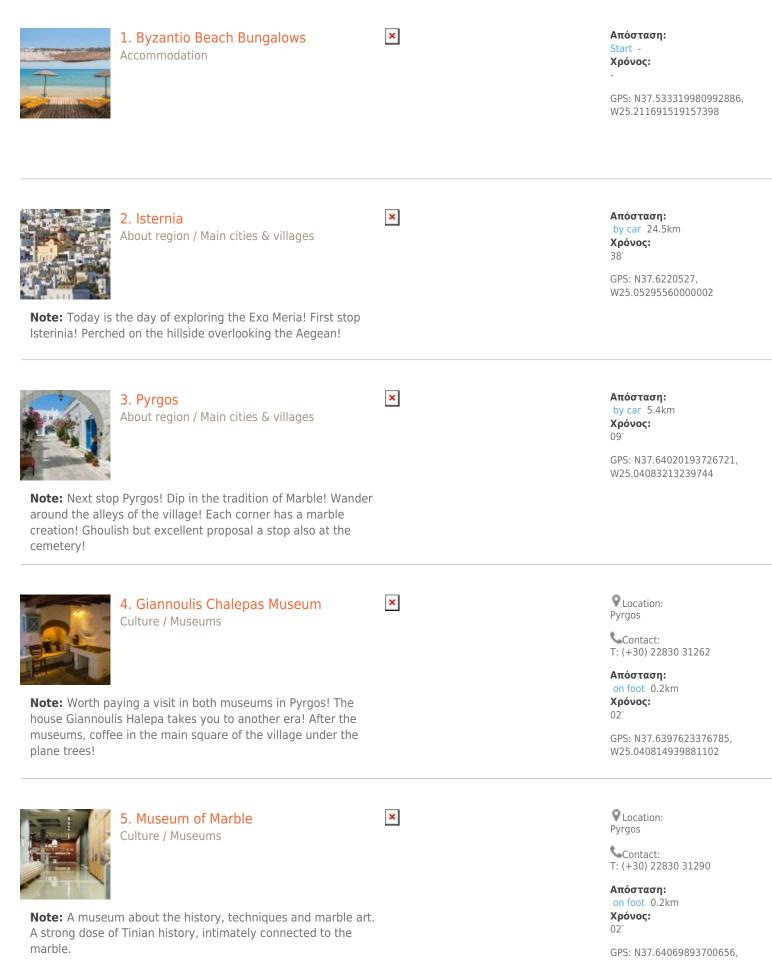
Note: Tinian wine under the stars and local delicacies!

Contact: (+30) 22830 22405, 22409

**Απόσταση:** on foot 0.0km **Χρόνος:** 00'

GPS: N37.53338804462783, W25.21165933264922





21-141-	1
S.D. Stranger 3	
聞して聞い	

6. Panormos

About region / Main cities & villages

×

×

**Απόσταση:** by car 2.8km **Χρόνος:** 05′

Απόσταση:

**Απόσταση:** by car 0.1km

**Χρόνος:** 00′

**Χρόνος:** 31΄

by car 2.3km

GPS: N37.65124559188487, W25.050981611309794

GPS: N37.65920668020629, W25.05967355146481

7. Agia Thalassa Nature / Beaches

**Note:** The first dive of the day will be to secluded beaches of Panormos Bay. The Agia Thalassa is quiet, with natural shade and Kavalourko even quieter with a wonderful surprise!



8. Kavalourko Nature / Beaches

**Note:** Here you will find the sculpture of Aeolus! Planitis ("Planet" the island with the lighthouse) right on the beach!



9. Aeolus Culture / Monuments & sights



×

**Απόσταση:** by car 0.0km **Χρόνος:** 

00′

GPS: N37.65986917623193, W25.0615806020744

GPS: N37.661037023419034, W25.062082175160185

Î I

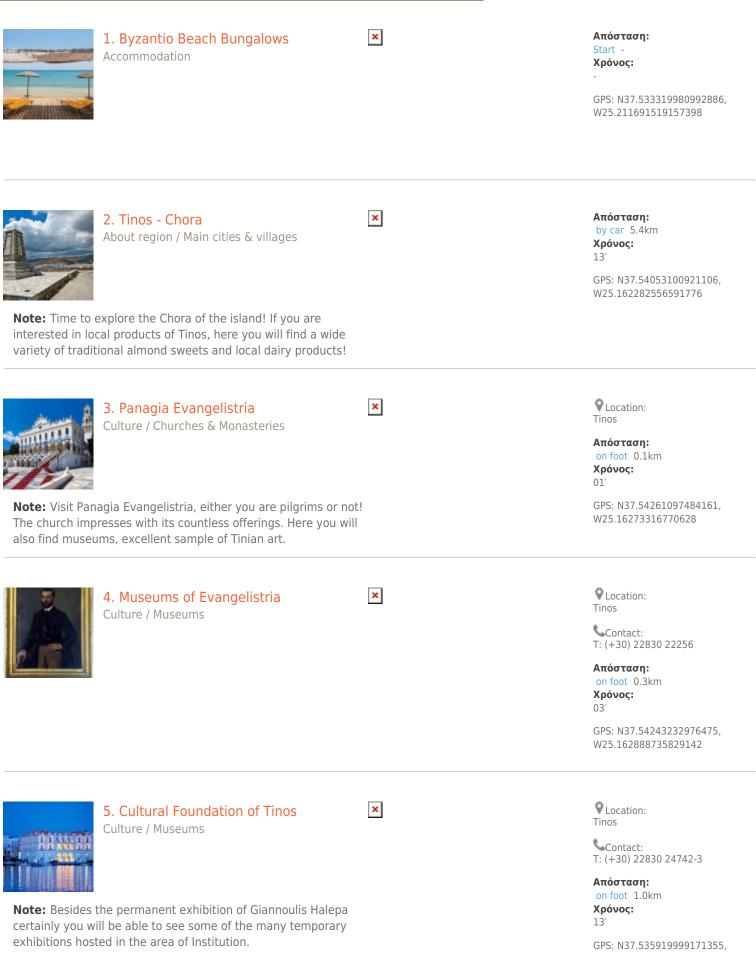
**10. Byzantio Beach Bungalows** Accommodation ×

**Απόσταση:** by car 33.2km **Χρόνος:** 56'

GPS: N37.533319980992886, W25.211691519157398

**Note:** How about relaxation & revitalization at the jacuzzi of the hotel?







6. Port of Tinos About region / Access & Useful info



**Απόσταση:** on foot 0.8km

**Χρόνος:** 10΄

GPS: N37.53860837178717, W25.1577120724304

Note: Good return! We will be glad to have you again!



### Tinos

#### Access

**By boat:** The island of Tinos is located relatively close to Piraeus port, since the distance with a speed boat is just 3,5 hours and with a ferry boat 5 hours. There are itineraries from and to Tinos available from the ports of Piraeus, Rafina (4 hours with the ferry or 2,5 with speedboat), Andros, Mykonos and Syros.

**By plane:** There isn't an airport in Tinos. You could use the airport of a nearby island, such as Syros or Mykonos and then with a boat reach Tinos. If you want to travel to Tinos in August, it would be better if you booked your plane or boat tickets early, since a lot of people visit the island because the celebration of 15th of August, the holiday of the Virgin Mary. www.hcaa-eleng.gr/greek/airports/syros/syros.html Athens Airport: (+30) 210 3530000

#### Local transportations

For your local transportations you can use Tinos Buses. There are often itineraries that connect Chora with the island's villages and beaches. If you decide to rent a car, the road network of the island is really good and will help you explore the island. You can get itineraries information in the website: <u>www.kteltinou.gr</u>

#### Useful telephone numbers

**Health Services** Ambulances: 166 Health Center of Tinos: (+30) 22830 22210, 23781-3 Health Center of Pyrgos: (+30) 22830 31831 **Municipality** City Hall of Tinos: (+30) 22833 60100-5 **Police Authorities** Police: 100 Police Department of Chora: (+30) 22830 22100, 22255 Tourist Police: (+30) 22830 23670 **Port Authorities** Port Authority of Tinos: (+30) 22830 22348, 22220 Port Authority of Piraeus: (+30) 210 226000-4 Fire Services, Forestry Fire Service: 199 Fire Service of Tinos: (+30) 22830 23129 Transportations Tinos Buses: (+30) 22830 22440 Tinos: (+30) 22830 22470 Pyrgos: (+30) 6977446176