

## Folegandros...can't wait!

Plan Days 4

Discovering the less known Cyclades!

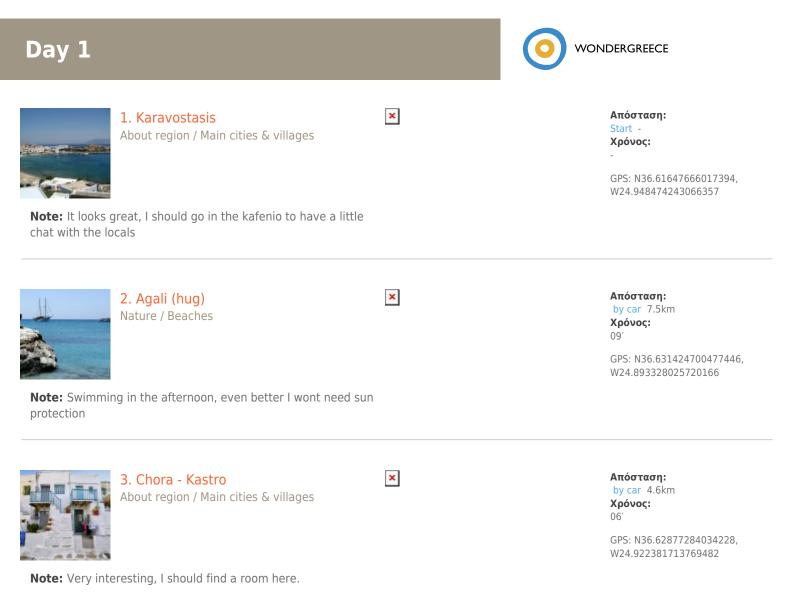
By: Bonnie

# PLAN SUMMARY



Day 1		
<ol> <li>Karavostasis         About region/Main cities &amp; villages</li> <li>Agali (hug)         Nature/Beaches</li> <li>Chora - Kastro         About region/Main cities &amp; villages</li> </ol>	×	
Day 2		
<ol> <li>Panagia Culture/Churches &amp; Monasteries</li> <li>Livadi Nature/Beaches</li> <li>Ano Meria About region/Main cities &amp; villages</li> </ol>	×	
Day 3		
<ol> <li>Kastro (Castle) About region/Main cities &amp; villages</li> <li>Ampeli (vineyard) Nature/Beaches</li> <li>Traditional events &amp; festivals About region/Traditional events &amp; Festivals</li> </ol>	×	
Day 4		
<ol> <li>Katergo Nature/Beaches</li> <li>Karavostasis</li> </ol>	×	

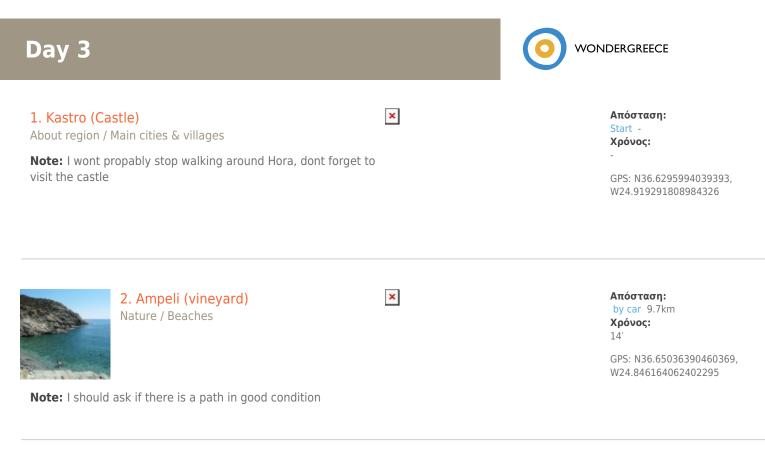
About region/Main cities & villages



#### Day 2 WONDERGREECE × ♀ Location: 1. Panagia Hora Culture / Churches & Monasteries Απόσταση: Start -Χρόνος: GPS: N36.6303140299035, Note: I should see the sun rising from up there W24.925600364587353 × Απόσταση: 2. Livadi by car 4.2km Nature / Beaches Χρόνος: 06′ GPS: N36.60693457525357, W24.95267994680171 Note: Time to see the beaches of the island, this one looks beautiful × Απόσταση: 3. Ano Meria by car 9.0km About region / Main cities & villages Χρόνος: 12′

Note: Have a walk there in the afternoon...

GPS: N36.64402839826085, W24.88298542775874

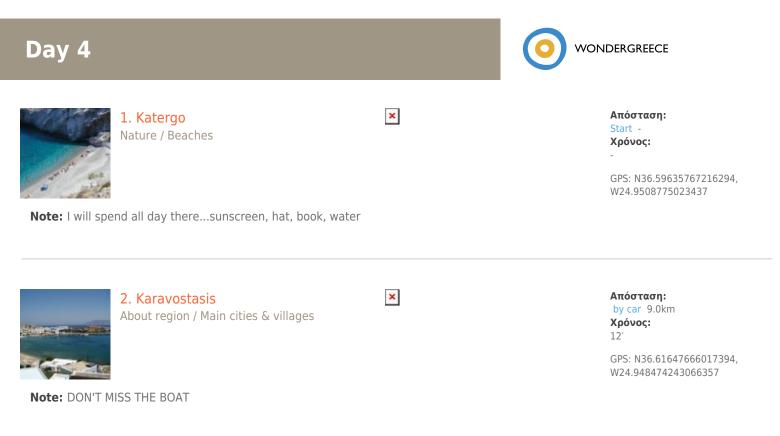


3. Traditional events & festivals

About region / Traditional events & Festivals

Note: Nice, there is a festival, I shouldn't forget the concert

**Απόσταση:** not available -**Χρόνος:** 





### Folegandros

#### Access

From Piraeus with high speed and conventional ferries (3.5-4 hours with speedboats 11 hours with conventional ships). Their frequency varies depending on the season. The island also has connections with other Cycladic islands (Milos, Santorini, Anafi, Sikinos, Syros, Paros, Naxos), Dodecanese islands and Crete with routes varying according to the season. The nearest airport is that of Santorini.

#### **Useful telephone numbers**

#### **Health Services**

Community Center: (+30) 22860 41222 Pharmacy: (+30) 22860 41540 **Municipality** Community of Folegandros: (+30) 22860 41285 **Police** Police Station: (+30) 22860 41249 **Port Authority** Port Authority: (+30) 22860 41530 **Other** Fuel supply port: (+30) 22860 41475, 41432 Lorry supplying water to the port: (+30) 22860 41051

#### **Useful information**

- 1. There are local buses which connect the port of Karavostasi with Hora and Ano Meria. There are always buses waiting when the boats arrive. In the island you will also find taxis.
- 2. There is an ATM machine under the Community Office
- 3. Boats connecting to the southern beaches leave from Karavostassis and Agali. There are also boat tours around the island.
- 4. There are no organized marinas, boats moor in the harbor, Karavostassis (maximum depth of 8m.)
- and the Bay of Agali called Vathi(maximum depth 29m.).
- 5. The island has a helipad